

Example Application of Aviation Safety Information System (AVSiS)

Prepared by:

Tim Fuller
Managing Director
AvSoft Limited
Myson House, Railway Terrace
RUGBY, Warwickshire CV21 3HL
United Kingdom
tel: +44 1788 540898

fax: +44 1788 540933 E-mail: tim.fuller@avsoft.co.uk

In Conjunction with:

GAIN Working Group B, Analytical Methods and Tools

September 2004



Preface

This example application has been prepared by AvSoft Limited in conjunction with the Global Aviation Information Network (GAIN) Working Group B (Analytical Methods and Tools) (WGB) as one of a number of such examples of the use of analytical methods and tools described in the "Guide to Methods & Tools for Airline Flight Safety Analysis". The intent of these example applications is to illustrate how various tools can be applied within an airline flight safety department, and provide additional information on the use and features of the tool and the value of such analysis. GAIN WG B hopes that these example applications will help increase the awareness of available methods and tools and assist the airlines as they consider which tools to incorporate into their flight safety analysis activities.

Each example application of an analytical method or tool is posted on the GAIN website (*www.GAINweb.org*). Readers are encouraged to check the website periodically for a current list of example applications, as further examples will be added as they become available.

Disclaimers; Non-Endorsement

All data and information in this document are provided "as is," without any expressed or implied warranty of any kind, including as to the accuracy, completeness, currentness, noninfringement, merchantability, or fitness for any purpose.

The views and opinions expressed in this document do not necessarily reflect those of the Global Aviation Information Network or any of its participants, except as expressly indicated.

Reference in this document to any commercial product, process, or service by trade name, trademark, servicemark, manufacturer, or otherwise, does not constitute or imply any endorsement or recommendation by the Global Aviation Information Network or any of its participants of the product, process, or service.

Notice of Right to Copy

This document was created primarily for use by the worldwide aviation community to improve aviation safety. Accordingly, permission to make, translate, and/or disseminate copies of this document, or any part of it, with no substantive alterations is freely granted provided each copy states, "Reprinted by permission from the Global Aviation Information Network." Permission to make, translate, and/or disseminate copies of this document, or any part of it, with substantive alterations is freely granted provided each copy states, "Derived from a document for which permission to reprint was given by the Global Aviation Information Network." If the document is translated into a language other than English, the notice must be in the language to which translated.

AVSiS

1 Introduction

1.1 OVERVIEW OF THE APPLICATION

AVSiS has been in use with a number of the world's airlines for many years now, during this time it has continued to grow and develop as AvSoft respond to customers' requests and suggestions. AVSiS enables Flight Safety Officers to log all safety related incidents, manage investigations and subsequently monitor trends and recurring events.

When a safety related incident has taken place, the reporter (e.g. the Captain) files an Air Safety Report (ASR) detailing the incident, his actions, then any consequences such as unscheduled landing, injuries, delays etc. These reports are passed to the safety officer and the report details are then entered into AVSiS.

(Note: AVSiS 2, will soon enable electronic reporting.)

The report is inputted directly into AVSiS by the Flight Safety Office staff. There is no need to format or edit the data. Simply input all the facts into the system. Much of the data is stored in special fields, which makes sorting and viewing the data much easier later. For example there are boxes into which users can input the speed and altitude, while many of the selections are from drop-down lists to promote consistency. Users can also add free text descriptions of the event.

There are five special events which, if selected, provide additional data capture forms. These five events types are: Birdstike, TCAS/Airprox, Dangerous Goods, GPWS and Wake Turbulence.

This system is of greater benefit to airlines than simply filing the paper reports as it allows for easy review of past incidents, providing a log of all reported incidents which can be sorted, filtered and viewed in a number of ways. Reports and queries can be run to quickly analyze the data and spot trends or reoccurring events.

There are two levels of analysis: logging, categorizing and analyzing the single reported event and analysis of historical trends.

These analyses may be carried out in three ways: (a) Using the grid view, users may filter, sort and review events in a list (Figure 1, below shows the main AVSiS screen including the grid view). (b) Using the standard reports, events may be filtered and shown graphically or as text. (c) Using the AVSiS Query Builder the user can filter and display on any fields including attachments.

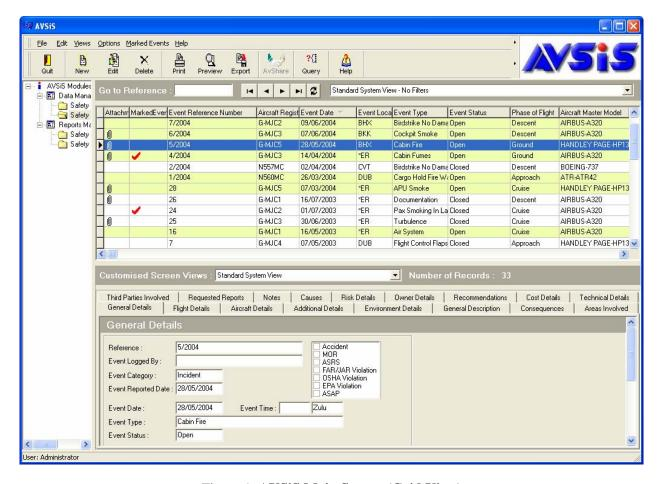


Figure 1 AVSiS Main Screen (Grid View)

1.2 INTRODUCTION TO THE EXAMPLE APPLICATION

This example illustrates the use of AVSiS through a typical event reported to the Flight Safety Officer, involving a bird strike at a foreign airport. In this example, the important things for the crew to note in the ASR would be the location of the event, time and date, weather conditions, speed, and altitude.

2 Input Data

Figure 2 shows part of the ASR for the example incident.

Operator	Event type		AVSiS Ref		CAA	. Occu	irrence				
ABC Airways	C Airways Bird Strike										
Flight 7972	Flight Phase Take Off		Date 12/Oc4/00		Time (Local 12:15				A/C Type 737-400		
Registration AS321	Altitude(ft) 200		Speed(kts) 160		ETOPS			Period of day			
Location Embessa	Route from Embessa		Route to London - LHR		Divert Location:						
wind(dim) 060 cloud(type) none rai cloud(ft) 0 wind(kts) 10						Runway State: Dry ice wet slush				snow	
visibility(km) 50	temp(c) + 22	snow light	<u></u>	re 🗆] c	Cat I		Cat II		Cat III	
Summary of Event	al III	× ×	. 0 5)	, ,					0001		
			ered Bird Strik								
	Made overweight landing on retunrn to Embessa after immediate turnaround										

Figure 2 Air Safety Report

This data entered into AVSiS using a series of input forms. The screen shot below, see figure 3, shows the general details page of the input form. As you can see, there are fields for most details, including Event Date, Event Type and Location amongst others. By inputting this data into these specific fields it enables easier sorting, filtering and analysis of the data during later stages.

The use of pop-ups and standard, internationally recognized lists, such as IATA/ICAO location identifiers, helps to promote consistency and virtually eliminates issues caused by conflicting spelling/wordings of similar events by different users.

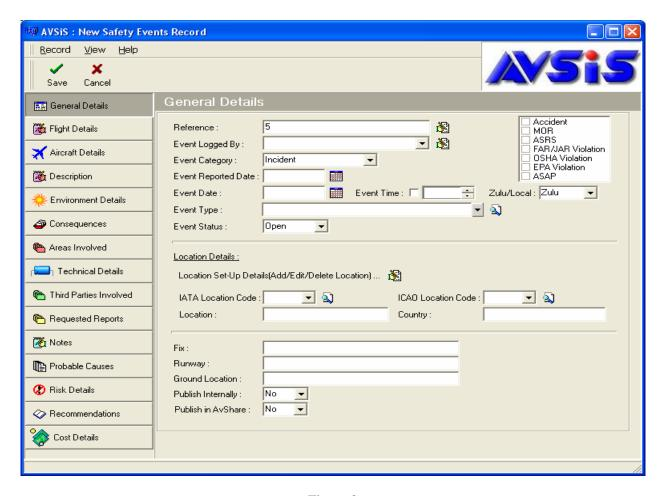


Figure 3

3 Tool Output and Application of the Results of Analysis

The first way of viewing and analysing the data is by the grid view, as shown below in figure 4. There are 4 standard views provided with the system, however the software has been designed from the outset to allow users to create and customise their own views, showing only the fields and records they are interested in.

Example Applications of Analytical Tools for Airline Flight Safety

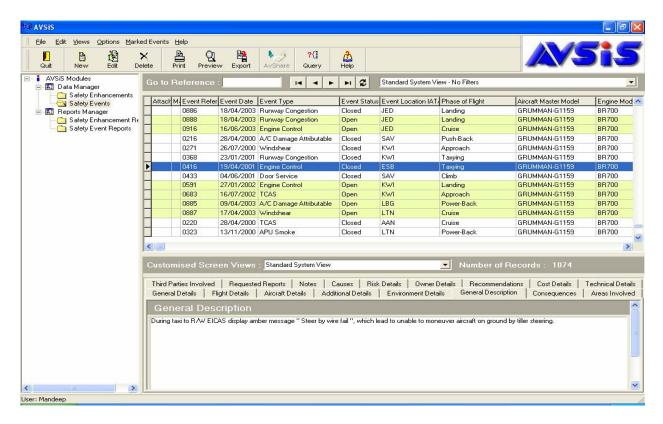


Figure 4

Figure 5 shows the screen to define the grid views. Here you can clearly see the four standard system views, together with two customized views created by the user 'Mandeep.' One of which clearly tells us it contains the standard fields (as in figure 4) yet is filtered to only show Bird Strike events. This view type is 'Local' which means it is only available to 'Mandeep' when he is logged into the system.

The second customized view, again shows the standard fields yet this time is filtered to only show events which have been classified as high risk within the system. This view is 'Public' which means it is available to all users.

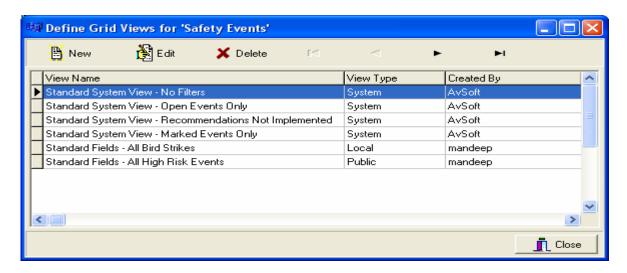


Figure 5

Example Applications of Analytical Tools for Airline Flight Safety

When in the grid view, you can change the sort order by simply clicking on the field heading as shown in figure 6, which has been sorted on Event Type alphabetically. This view can also be changed by clicking and dragging the fields to different positions.

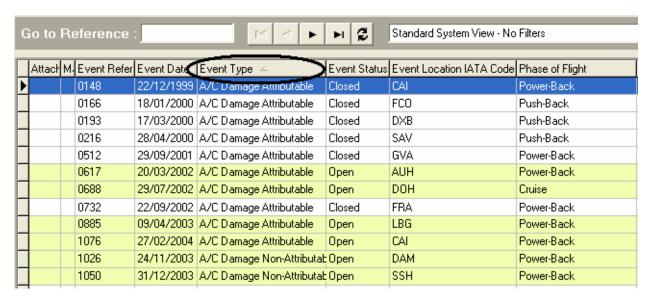


Figure 6

The second way of viewing the data is by the standard reports as shown in Figure 7. The option highlighted 'Incident By Event Type' produces a bar chart listing all the differing types of events that have been recorded, ranked by the number of occurrences of each, as shown in Figure 8.

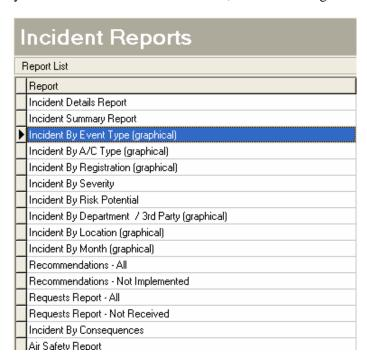


Figure 7

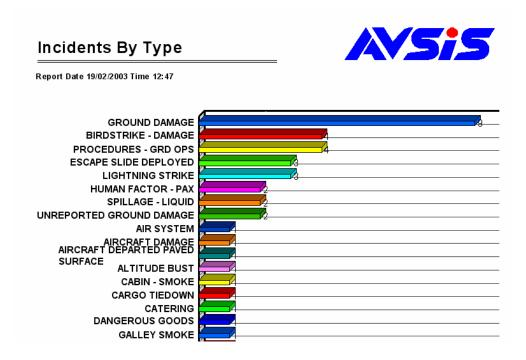


Figure 8

Other reports are available to view reports in more detail, as shown in Figure 9. It is then easy to review these and look for common threads between them, such as a high number of birdstrikes occur at one airport, or at a certain time of day.

Incidents By Type



Total Incidents 54 Page 1 of 1

Total BIRDSTRIKE - DAMAGE Incidents 4

Reference:	043	Status :	Open	Severity:	1	Flight :	156	
Date:	11/Oct/2000	Time:	10:20			Reg:	A\$111	
In cident:	BIRDSTRIKE - DAM.	AGE			A/C Type:	737		
0 wner:				A/C Model:				
Location:	Unknown				Serial:	500		
Risk:	Stage 1 - Possible in	jury and/or ai	roraft dam	age.	Phase:	GROUND		
Description : Evidence of bir	dstrike found on arriva	ILHR						
Cause: U	Cause: Under investigation							

Reference:	044	Status :	Open	Severity:	5	Flight :	7972
Date:	12/Oct/2000	Time:	12:15			Reg:	A\$321
Incident:	BIRDSTRIKE - DAM	AGE			A/C Type:	737	
0 wner :						A/C Model:	400
Location:	Embessa				Serial:	1234	
Risk:	Stage 1 - Possible in	ijury and/or a	ircraft dam	nage.	Phase:	TAKE-OFF	
D escription	Description :						
Birdstrike on 1st Officers windscreen							
Cause: Under investigation							

Figure 9

Without a computerized system that the safety officer can easily view and manipulate, it would take a long time to go through the paper reports looking for similar events. The speed and simplicity of the system enables the FSO to spot trends quickly and focus on seeing that action is taken. Similarly, the FSO could filter viewing the ground damage events and see whether they mainly happen at one or two airfields.

The third and final way of viewing the data is by the AVSiS Query Builder, as shown in figure 10. All the fields in the system are listed down the left hand side, under their groupings. By clicking on the three tabs at the top of the right hand side of the screen, you can customize the result to meet your exact requirements. Firstly it is used to select the fields you want in the final query i.e. the column headings you want in the final report, the filter you wish to apply i.e. to restrict the records. Rather than view the whole dataset you can filter to only show particular types of records, for example 'Open Events' only. Lastly you can specify the sort order of the report, i.e. you can set-up the report to be in Date order, or Event Reference Number order etc.

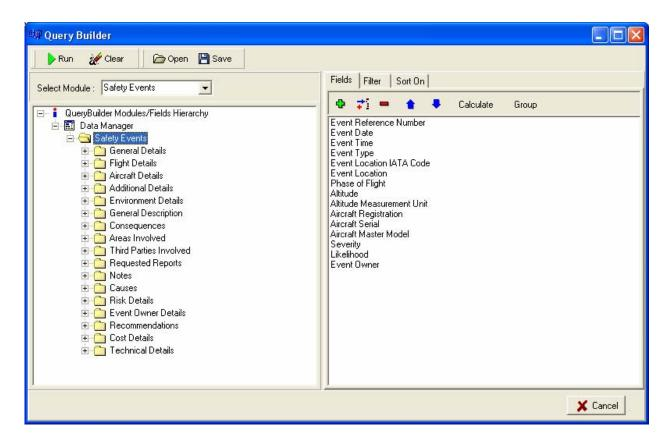


Figure 10 AVSiS Query Builder

Once the user has made the desired selections, clicking on 'RUN' causes the query to be processed and the results displayed, as shown in Figure 11.

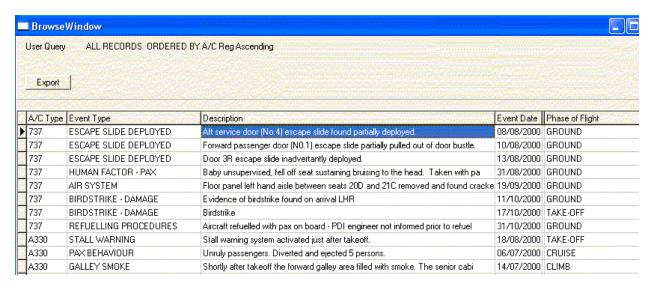


Figure 11

The data for the selected records shown on the screen can be exported to create graphs or charts in other programs. Queries can also be saved and rerun at regular intervals to help notice trends and recognize reoccurring events. Query Builder can also be used to create groupings on certain fields, when used in

Example Applications of Analytical Tools for Airline Flight Safety

conjunction with the 'COUNT' function, displays data at the summary level. For example, figures 12 and 13 show summary reports. Figure 12 shows a simple listing of event types together with how many times they've happened to this fictional airline. It clearly shows that weather, ATC, and Birdstrikes are the major issues that affect this airline. Figure 13 shows which aircraft types have the most occurrences.

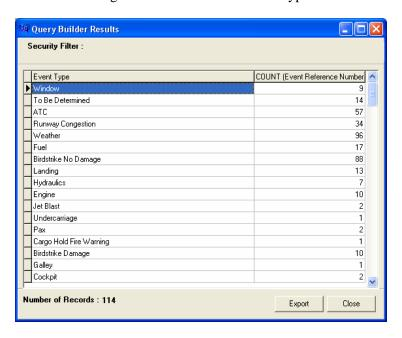


Figure 12 Summary Report

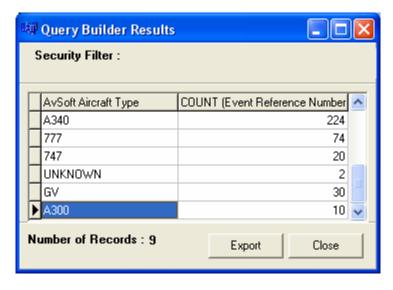


Figure 13 Summary Report